

Block : A (RESIDENTIAL)

Floor Name	Total Built Up Area (Sq.mt.)	Deductions (Area in Sq.mt.) Parking	Proposed FAR Area (Sq.mt.) Resi.	Total FAR Area (Sq.mt.)	Tnmt (No.)
Second Floor	26.09	0.00	26.09	26.09	00
First Floor	26.09	0.00	26.09	26.09	00
Ground Floor	35.20	0.00	35.20	35.20	01
Stilt Floor	35.20	27.55	0.00	7.65	00
Total:	122.58	27.55	87.38	95.03	01
Total Number of Same Blocks :	1				
Total:	122.58	27.55	87.38	95.03	01

UnitBUA Table for Block :A (RESIDENTIAL)

FLOOR	Name	UnitBUA Type	UnitBUA Area	Carpet Area	No. of Rooms	No. of Tenement
SECOND FLOOR PLAN	SPLIT R1	FLAT	0.00	0.00	1	0
FIRST FLOOR PLAN	SPLIT R1	FLAT	0.00	0.00	1	0
GROUND FLOOR PLAN	SPLIT R1	FLAT	87.37	87.37	3	1
Total:	-	-	87.37	87.37	5	1

FAR & Tenement Details

Block	No. of Same Bldg	Total Built Up Area (Sq.mt.)	Deductions (Area in Sq.mt.)	Proposed FAR Area (Sq.mt.)	Total FAR Area (Sq.mt.)	Tnmt (No.)
			Parking	Resi.		
A (RESIDENTIAL)	1	122.58	27.55	87.38	95.03	01
Grand Total:	1	122.58	27.55	87.38	95.03	1.00

Required Parking(Table 7a)

Block	Туре	Subligg	Area	Un	its
Name	туре	SubUse	(Sq.mt.)	Reqd.	P
A (RESIDENTIAL)	Residential	Plotted Resi development	50 - 225	1	
	Total :		-	-	-
Parking Che	ck (Table	e 7b)			

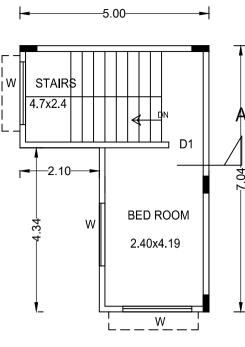
Vehicle Type	Re		
venicie i ype	No.	Area (Sq.mt.)	No.
Car	1	13.75	1
Total Car	1	13.75	1
TwoWheeler	-	13.75	2
Other Parking	-	-	-
Total			

Block USE/SUBUSE Details

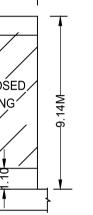
Block Name	Block Use	Block SubUse	Block Str
A (RESIDENTIAL)	Residential	Plotted Resi development	Bldg upto 11

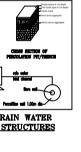
SCHEDULE OF JOINERY:

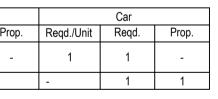
BLOCK NAME	NAME	LENGTH	HEIGHT
A (RESIDENTIAL)	D2	0.75	2.10
A (RESIDENTIAL)	D1	0.91	2.10
A (RESIDENTIAL)	M.D	1.10	2.10
SCHEDULE C	F JOINERY:		
BLOCK NAME	NAME	LENGTH	HEIGHT
A (RESIDENTIAL)	V	1.00	0.60
A (RESIDENTIAL)	W	2.20	1.20

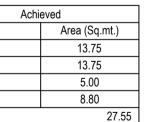


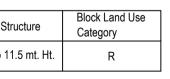
SECOND FLOOR PLAN

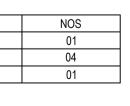


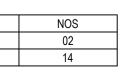












Approval Condition :

This Plan Sanction is issued subject to the following conditions :

1. Sanction is accorded for the Residential Building at 18, 2nd cross, SHAMPURA ROAD, KG HALLI, Bangalore.

a).Consist of 1Stilt + 1Ground + 2 only.

2.Sanction is accorded for Residential use only. The use of the building shall not be deviated to any other use. 3.27.55 area reserved for car parking shall not be converted for any other purpose.

4. Development charges towards increasing the capacity of water supply, sanitary and power main has to be paid to BWSSB and BESCOM if any. 5. Necessary ducts for running telephone cables, cubicles at ground level for postal services & space for dumping garbage within the premises shall be provided.

6. The applicant shall INSURE all workmen involved in the construction work against any accident / untoward incidents arising during the time of construction. 7. The applicant shall not stock any building materials / debris on footpath or on roads or on drains.

The debris shall be removed and transported to near by dumping yard. 8. The applicant shall maintain during construction such barricading as considered necessary to prevent dust, debris & other materials endangering the safety of people / structures etc. in & around the site.

9. The applicant shall plant at least two trees in the premises.

10.Permission shall be obtained from forest department for cutting trees before the commencement of the work. 11.License and approved plans shall be posted in a conspicuous place of the licensed premises. The

building license and the copies of sanctioned plans with specifications shall be mounted on a frame and displayed and they shall be made available during inspections.

12. If any owner / builder contravenes the provisions of Building Bye-laws and rules in force, the Architect / Engineer / Supervisor will be informed by the Authority in the first instance, warned in the second instance and cancel the registration if the same is repeated for the third time. 13. Technical personnel, applicant or owner as the case may be shall strictly adhere to the duties and responsibilities specified in Schedule - IV (Bye-law No. 3.6) under sub section IV-8 (e) to (k). 14. The building shall be constructed under the supervision of a registered structural engineer. 15.On completion of foundation or footings before erection of walls on the foundation and in the case

of columnar structure before erecting the columns "COMMENCEMENT CERTIFICATE" shall be obtained. 16.Drinking water supplied by BWSSB should not be used for the construction activity of the building. 17. The applicant shall ensure that the Rain Water Harvesting Structures are provided & maintained in good repair for storage of water for non potable purposes or recharge of ground water at all times having a minimum total capacity mentioned in the Bye-law 32(a).

18.If any owner / builder contravenes the provisions of Building Bye-laws and rules in force, the authority will inform the same to the concerned registered Architect / Engineers / Supervisor in the first instance, warn in the second instance and cancel the registration of the professional if the same is repeated for the third time.

19. The Builder / Contractor / Professional responsible for supervision of work shall not shall not materially and structurally deviate the construction from the sanctioned plan, without previous approval of the authority. They shall explain to the owner s about the risk involved in contravention of the provisions of the Act, Rules, Bye-laws, Zoning Regulations, Standing Orders and Policy Orders of the BBMP.

20.In case of any false information, misrepresentation of facts, or pending court cases, the plan sanction is deemed cancelled.

Special Condition as per Labour Department of Government of Karnataka vide ADDENDUM (HosadaagiHoodike) Letter No. LD/95/LET/2013, dated: 01-04-2013 :

1.Registration of

Applicant / Builder / Owner / Contractor and the construction workers working in the construction site with the "Karnataka Building and Other Construction workers Welfare Board"should be strictly adhered to

2. The Applicant / Builder / Owner / Contractor should submit the Registration of establishment and list of construction workers engaged at the time of issue of Commencement Certificate. A copy of the same shall also be submitted to the concerned local Engineer in order to inspect the establishment and ensure the registration of establishment and workers working at construction site or work place. 3. The Applicant / Builder / Owner / Contractor shall also inform the changes if any of the list of workers engaged by him.

4.At any point of time No Applicant / Builder / Owner / Contractor shall engage a construction worker in his site or work place who is not registered with the "Karnataka Building and Other Construction workers Welfare Board".

Note :

.

1.Accommodation shall be provided for setting up of schools for imparting education to the children o f construction workers in the labour camps / construction sites. 2.List of children of workers shall be furnished by the builder / contractor to the Labour Department

which is mandatory. 3.Employment of child labour in the construction activities strictly prohibited. 4. Obtaining NOC from the Labour Department before commencing the construction work is a must.

5.BBMP will not be responsible for any dispute that may arise in respect of property in question. 6.In case if the documents submitted in respect of property in question is found to be false or fabricated, the plan sanctioned stands cancelled automatically and legal action will be initiated.

									Ν
								SCALE	: 1:100
			PLOT BOUNDARY ABUTTING ROAD PROPOSED WORK (CO EXISTING (To be retain	,					
			EXISTING (To be demo	lished)					
AREA STA		BBMP)		DATE: 01/11/2018					
Authority: E Inward_No:			Plot Use: R	esidential e: Plotted Resi devel	onment				
Proposal Ty Nature of S Location: R Building Lin Zone: East Ward: Ward	Type: Suva ype: Buildin anction: Ne ing-II ne Specifiec d-023	arna Parvangi ng Permission	Land Use Z Plot/Sub Plo PID No. (As	one: Residential (Ma	in) 94-313-18	AMP	JRA ROAD, KG	HALLI	
AREA DET AREA OF	AILS: PLOT (Mii	nimum)	(A)					SQ.MT. 54.84	
	A OF PLO	κ	(A-Deductio	ons)				54.84	
		sible Coverage a ed Coverage Are	1 /					41.13 35.20	
	Balance	ed Net coverage e coverage area l						35.20 5.93	
FAR CHE	Permiss		er zoning regulation 201	()				95.97	
	Allowab	ole TDR Area (60	Ring I and II (for amalg % of Perm.FAR) ithin Impact Zone (-)	amateu plot -)				0.00 0.00 0.00	
	Total Pe	erm. FAR for Plot w erm. FAR area (ntial FAR (91.95%	1.75)					0.00 95.97 87.37	
	Propose	ed FAR Area ed Net FAR Area						95.02 95.02	
BUILT UF		e FAR Area (0.02	<u>,</u>					0.95	
		ed BuiltUp Area ed BuiltUp Area						122.58 122.58	
oproval I ayment D		5/28/2020 5:5	8:28 PM						
Sr No.	N	Challan Jumber	Receipt Number	Amount (INR)	Payment Mo	ode	Transaction Number	Payment Date	Remark
Sr No.	N			, , ,	Payment Mc	de		Payment Date 03/21/2020 8:50:01 AM Remark -	Remark -
	N	lumber 7785/CH/19-20 No.	Number	20 557.59 Head		ode	Number 10060968019 Amount (INR)	03/21/2020 8:50:01 AM	Remark
	N	lumber 7785/CH/19-20 No. 1	Number BBMP/47785/CH/19-2	20 557.59 Head Scrutiny Fee	Online	ode	Number 10060968019 Amount (INR)	03/21/2020 8:50:01 AM	Remark
	N	Aumber 7785/CH/19-20 No. 1 0WNER SIGNA OWNER NUMBE	BBMP/47785/CH/19-2 BBMP/47785/CH	Head Scrutiny Fee HOLDER'	Online Online		Number 10060968019 Amount (INR) 557.59	03/21/2020 8:50:01 AM Remark	
pproval 5/2020 _ subje	by by	ARCHI ARCHI ARCHI ARCHI MEHBOC	BBMP/47785/CH/19-2 BBMP/47785/CH	Head Scrutiny Fee Scrutiny Fee HOLDER' HOLDER' SS WITHITACT NU ,2ND CROS Main, V.R. Puram, bengaluru - 560 003. o 12-03-2023	Online Online	<pre></pre>	Number 10060968019 557.59	03/21/2020 8:50:01 AM Remark	
	by	ARCHI ARCHI ARCHI ARCHI ARCHI SIGNA OWNER SIGNA OWNER NUMBE SYED W/ ARCHI /SUPE MEHBOC VENKAT PROJEC PLAN OF AT SITE ROAD, K	BBMP/47785/CH/19-2 BBMP/47785/CH/19-2 BBMP/47785/CH/19-2 General Content Solution of the second seco	HOLDER' HOLDER' HOLDER' HOLDER' HOLDER' HOLDER' SS WITH ITACT NU 200 1000			Number 10060968019 Amount (INR) 557.59 RA ROAD I, 50/2007-0 JILDING OSS,SH	03/21/2020 8:50:01 AM Remark	
proval 5/2020 _ subje	by	ARCHI ARCHI ARCHI ARCHI ARCHI SIGNA OWNER SIGNA OWNER SYED W/ ARCHI PROJEC PLAN O AT SITE ROAD, K PID NO:	BBMP/47785/CH/19-2 BBMP/47785/CH/19-2 BBMP/47785/CH/19-2 BBMP/47785/CH/19-2 C GPA GPA GPA GPA GPA GPA GPA GPA GPA GPA	HOLDER' Holder' HOLDER' HOLDER' HOLDER' HOLDER' SS WITHITACT NU 200 100 100 100 100 100 100 100	Online Online	AIN 	Number 10060968019 Amount (INR) 557.59 Amount (INR) 50/2007-0 JILDING OSS,SH 0, BANG 03-2020	03/21/2020 8:50:01 AM Remark	

									_	
		С	OLOR INDE	EX					SCALE	: 1:100
			PLOT BOUNDARY ABUTTING ROAD PROPOSED WOR EXISTING (To be r	K (COVI						
			EXISTING (To be a		ed)					
AREA STAT		3BMP)			TE: 01/11/2018					
Authority: B Inward_No:	BMP			se: Resid	dential Plotted Resi devel	onmont				
Proposal Ty Nature of Sa Location: Ri Building Lino Zone: East Ward: Ward	Type: Suva /pe: Buildin anction: Ne ing-II e Specified J-023	arna Parvangi g Permission	Land U Plot/Su PID No	Jse Zone ub Plot N p. (As pe	e: Residential (Ma	in) 94-313-18	SHAMP	URA ROAD, KG	HALLI	
AREA DET			(A)						SQ.MT. 54.84	
NET ARE	A OF PLOT GE CHECK	Γ	, ,	ductions))				54.84	
COVERAG	Permiss	ible Coverage a	· /						41.13	
	Achieve	ed Coverage Are	area (64.19%)						35.20 35.20	
FAR CHE	CK	coverage area l	, ,						5.93	
	Addition	nal F.A.R within F	er zoning regulation Ring I and II (for a	,	,				95.97 0.00	
	Premiur	n FAR for Plot w	% of Perm.FAR) ithin Impact Zone((-)					0.00	
	Residen	erm. FAR area (ntial FAR (91.95%							95.97 87.37	
	Achieve	ed FAR Area ed Net FAR Area	· · ·						95.02 95.02	
BUILT UP	AREA CH		2)						0.95	
		ed BuiltUp Area ed BuiltUp Area							122.58 122.58	
pproval [ayment D		/28/2020 5:5	8:28 PM							
Sr No.	/etans									
01110.		hallan	Receipt		Amount (INR)	Payment	Mode	Transaction	Payment Date	Remar
1	N	hallan umber 785/CH/19-20	Receipt Number BBMP/47785/CH	1/19-20	Amount (INR) 557.59	Payment		Transaction Number 10060968019	Payment Date 03/21/2020	Remar -
1	N	umber	Number		, ,	-		Number	-	Remar
1	N BBMP/47	umber 785/CH/19-20 1	Number BBMP/47785/CH	S	557.59 Head crutiny Fee	Onlin		Number 10060968019 Amount (INR)	03/21/2020 8:50:01 AM	Remar
	BBMP/47	umber 785/CH/19-20 No. 1 0WNER SIGNA OWNER NUMBE	Number BBMP/47785/CH BBMP/47785/CH C R R R R B B B B B B B B B B B B B B B	S S A H RES ONT -18,2	557.59 Head crutiny Fee OLDER' OLDER' SS WITH ACT NU ND CROSS	Onlin	IP IN IR	Number 10060968019 Amount (INR) 557.59	03/21/2020 8:50:01 AM Remark	
proval 5/2020 subje	by	umber 785/CH/19-20 No. 1 OWNER SIGNA OWNER SIGNA OWNER SYED W/ ARCHI /SUPE MEHBOO	Number BBMP/47785/CH BBMP/47785/CH C R R R R B B B B B B B B B B B B B B B	S S S S S S S S S S S S S S S S S S S	557.59 Head crutiny Fee OLDER' OLDER' SS WITH ACT NU ND CROSS MITH ND CROSS	Onlin Onlin S ID JMBE 5,SHAI S,SHAI		<u>Number</u> 10060968019 Amount (INR) 557.59	K G HALL	Remar
pproval 5/2020	by	UMBER 785/CH/19-20 No. 1 No. 1 OWNER SIGNA OWNER SIGNA OWNER SYED W/ ARCHI /SUPE MEHBOO VENKAT	Number BBMP/47785/CH BBMP/47785/CH C R C R C R C R C R C R C R C R C R C	S S S S S S S S S S S S S S S S S S S	557.59 Head crutiny Fee OLDER' OLDER' SS WITH ACT NU ND CROSS and V.R. Puram, Induru - 550 003. 203-2023 NEER SIGNAT FH CROSS M, BANGA M, BANGA M, BANGA			Number 10060968019 Amount (INR) 557.59 SAROAD RAROAD	X G HALL	
oproval 5/2020 subje	by	UMBER 785/CH/19-20 No. 1 No. 1 OWNER SIGNA OWNER SIGNA OWNER SYED W/ ARCHI /SUPE NUMBE SYED W/ PROJEC PLAN OF AT SITE ROAD, K PID NO:	BBMP/47785/CH BBMP/47785/CH BBMP/47785/CH C C C C C C C C C C C C C C C C C C	S S S S S S S S S S S S S S S S S S S	557.59 Head crutiny Fee OLDER' OLDER' SS WITH ACT NU ND CROSS M, DANGA NEER SIGNAT FH CROSS M, BANGA Jud Cause CRESIDE ATED AT CRESIDE ATED AT SV WARE			<u>Number</u> 10060968019 Amount (INR) 557.59	X G HALL	

The plans are approved in accordance with the acceptance for approval by the Assistant Director of town planning (EAST) on date: 28/05/2020		OWNER / GPA HOLDER'S SIGNATURE
The plans are approved in accordance with the acceptance for approval by the Assistant Director of town planning (EAST) on date: 28/05/2020		OWNER'S ADDRESS WITH NUMBER & CONTACT NU SYED WAJEED NO-18,2ND CROSS
The plans are approved in accordance with the acceptance for approval by the Assistant Director of town planning (EAST) on date: 28/05/2020 vide lp number: BBMP/Ad.Com./EST/0006/20-21		Reg. No. B.C.C./B.L3.6/E-3150/07-08 No: 3, 6th Cross, 5th Main, V.R. Puram, Pal. ce Guttahalli, Bengaluru - 560 003.
Name : LAKSHMANA PRDJECT TITLE PROJECT DETAILS Designation : Assistant Director Town Planning (ADTP) Organization : BRUHAT BANGALORE MAHANAGARA PROJECT DETAILS PALIKE Date : 24-Jun-2020 17: 19:34 PLAN OF PROPOSED RESIDE	the Assistant Director of town planning (EAST) on date: $28/05/2020$ vide lp number: BBMP/Ad.Com./EST/0006/20-21 subject to terms and conditions laid down along with this building plan approval.	ARCHITECT/ENGINEER /SUPERVISOR 'S SIGNAT MEHBOOB BASHA 03,6TH CROSS VENKATARANGAPURAM, BANGA
ROAD, K G HALLI, NEW WARE PID NO: 94-313-18	Name : LAKSHMANA Designation : Assistant Director Town Planning (ADTP) Organization : BRUHAT BANGALORE MAHANAGARA PALIKE Date : 24-Jun-2020 17: 19:34	PROJECT DETAILS PLAN OF PROPOSED RESIDE AT SITE NO-18, SITUATED AT ROAD, K G HALLI, NEW WARE
	ASSISTANT DIRECTOR OF TOWN PLANNING (EAST)	DRAWING TITLE : 12087 10-51
BHRUHAT BENGALURU MAHANAGARA PALIKE SHEET ND : 1	BHRUHAT BENGALURU MAHANAGARA PALIKE	SHEET NO :1